







Dynamic GIS platform for mobile services

Guido Colombo – CEO



















bMooble | CROSS PLATFORM MOBILE TECHNOLOGY AND SERVICES

COMPANY AT A GLANCE

- **Mooble** is a **high-tech software company** located at the incubator for innovative enterprises of the Polytechnic in Turin. Founded in 2008.
- The bM technology offers a high productivity platform to effectively exploit the rapidly growing mobile services business in B2B, B2C and M2M.
- > The bM patented technology based on a **three tiers architecture platform** supports businesses and organizations to generate sophisticated mobile services in a matter of days accessing any kind of information available in the cloud, existing information systems, open data, sensors and internet objects **ready for the loT arena**.
- The bM B2B2C indirect business model based on a growing domestic and int'l business partner network enables rapid company expansion



bMooble | SOLUTION POSITIONING along

Gartner classifications

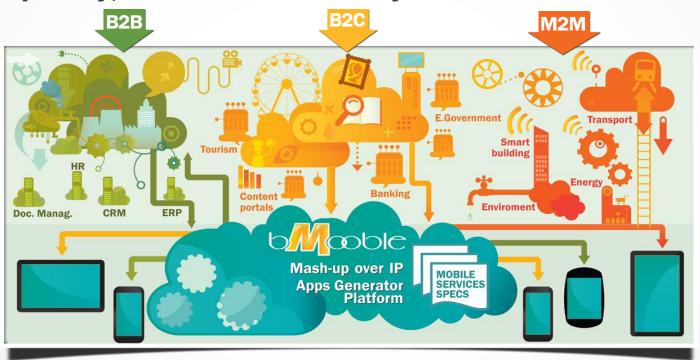
we at bM present our solution according to Gartner classification and guidelines

- **>** b**M**ooble is pure-play MADP (Mobile Application Development Platform) vendor
- We offer a specialized platform to generate and manage mobile services through:
 - Our application generator, to produce hybrid+ app and web browser applications from a single point of specs, designed by Technical business analysts who prefer high-level fourth-generation languages (4GLs) and form builders
 - Our mobile middleware, to enable our applications to communicate securely with enterprise applications and Internet of Things, running on servers and cloud services, as well as providing application management functions.
- > We offer b**M** Rapid Mobile Development approach for:
 - Designing, developing, testing, deploying and maintaining mobile services
 - Supporting the Living Lab approach when users are involved since the codesign phase
 - Supporting Rapid Embedded Prototyping in the M2M arena



bMooble | CROSS PLATFORM MOBILE TECHNOLOGY AND SERVICES

Using existing systems, data and machines, sophisticated mobile services can be deployed quickly, accessible from any device



- BYOD (bring your own device) ✓ What's around me ✓
- ✓ All-in-One app
- ✓ On-line off-line
- ✓ Data security

- ✓ Mobile analytics
- Mobile monitoring & control
- ✓ Mobile payments ✓ IT services integration
- ✓ Mobile GIS
 ✓ Operational redundancy
 - ✓ Supply chain integration



We provide built-in functionalities that innovative mobile services have to offer today



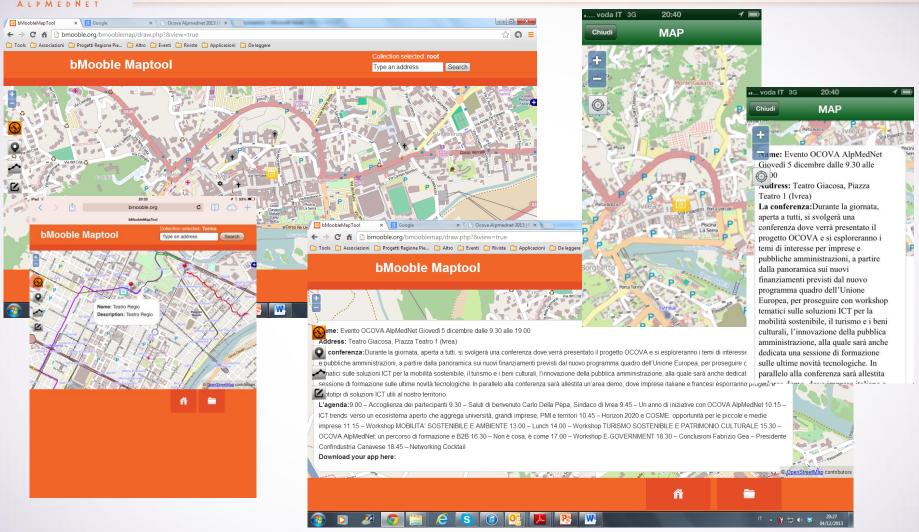
- > Built-in component for LBS
 - Geolocalized custom information
 - Automatic Integration with mobile apps
 - Notification management
 - Last minute offering management
 - On line mobile analytics



Geolocalized custom information

- Every institutions, businesses, private citizens are able to design their own indoor and outdoor tours by:
 - Selecting the type of map to be used (Google-map, Openstreet-map, custom map)
 - Reusing existing OPEN information from the territory
 - Inserting new information as POI, routes, areas
 - Categorizing each of them
 - Augmenting reality for each of them adding texts, pictures, video
- Tours or single information elements can be shared based on granted authorization as:
 - Private tours among friends
 - Public tours where everyone can take advantage from "certified information"





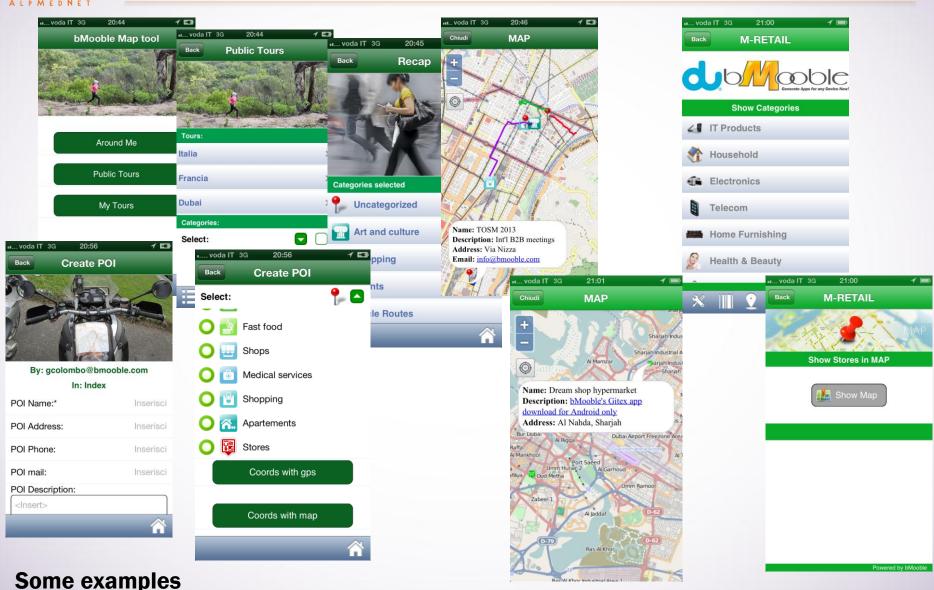
Information can be directly added from a map by using PC, tablet or smartphone



Automatic Integration with mobile apps

- bMooble MAP tool offers direct integration with mobile apps
 - Navigation and selection of localized information by categories or proximities
 - Creation of new localized information within the app
 - User tracking facility (optimized for battery consumption)
- > QRcode integration
 - > To directly link custom information into a maps
 - To improve mobile app distribution channel







Notifications and last minute offering management

- Geofenced alerts and notifications
 - Based on user profile
 - Based on geographic limitations
 - Based on timeframe limitations
- Geofenced last minute offerings
 - To distribute custom coupons
 - To book services and products
 - To make mobile payments



Online mobile analytics

- Customer engagement metrics
 - How users use the apps
 - Where users are based
- Goemarketing
 - To analyse geolocalized information
 - per inquiry frequency
 - on time distribution



voda IT 3G

Back

12:12

Mobile Analytics



bMooble | MARKET RECOGNITIONS

 Open Innovation in Alpine SMEs

Open Alps is funded by the Alpine Space Program 2007-2013, as a part of the "European Territorial Cooperation".





bMooble is a winner of the Open Innovation Award 2013 Lyon 26 june









Guido Colombo gcolombo@bmooble.com www.bmooble.com +39 393 9753750

OCOVA AlpMedNet Forum

dove la tecnologia è opportunità là où la technologie est une opportunité

IVREA 5-6 Dicembre 2013













in collaborazione con

con il contributo di